







National Reference Systems of the RUSSIAN FEDERATION, used in GLONASS. including the user and fundamental segments

8-th Meeting of the International Committee on Global Navigation Satellite Systems

Dubai, United Arab Emirates, 2013

Authors: V. Vdovin (TSNIImash) Speaker: M. Vinogradova (TSNIImash)

November 11, 2013 WG D – Reference Frames, Timing and Applications



GLONASS Geodetic Basic



Responsible organization for the GLONASS geodesy:

Ministry of Defense of the Russian Federation

- ✓ creating, maintaining and developing the PZ-90 System
- ✓ creating and maintaining the GEOIK geodetic systems which are the engineering infrastructure of PZ-90 System
- ✓ implementation of the necessary PZ-90 System parameters in Ground Control and GLONASS ballistics
- ✓ software: Ministry of Defense

Responsible organization for users of the GLONASS geodesy in the Russian Federation : Rosreestr

✓ creating, maintaining and developing of the SK-42/SK-95/GRS-2011 Geodetic Reference Systems (GRS)

✓ providing GLONASS users with GRS parameters and navigation maps
✓ software: Rosreestr and BERNESE (for GRS-2011)





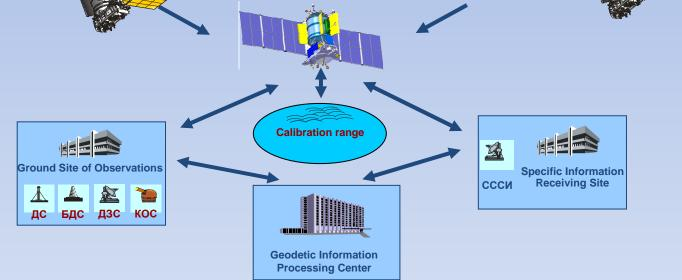
Three versions of the PZ-90 System

- PZ-90 established in 2000
- PZ-90.02 established in 2007
- PZ-90.11 established in 2012

The basic principles of creating the PZ-90.11

- Satellite dynamic technique
- > The generalized least squares
- Common terrestrial reference ellipsoid parameters and Earth's gravity field models remain unchanged
- > Consistent with ITRF at epoch 2011.0 at the centimeter level





GEOIK-2 goals:

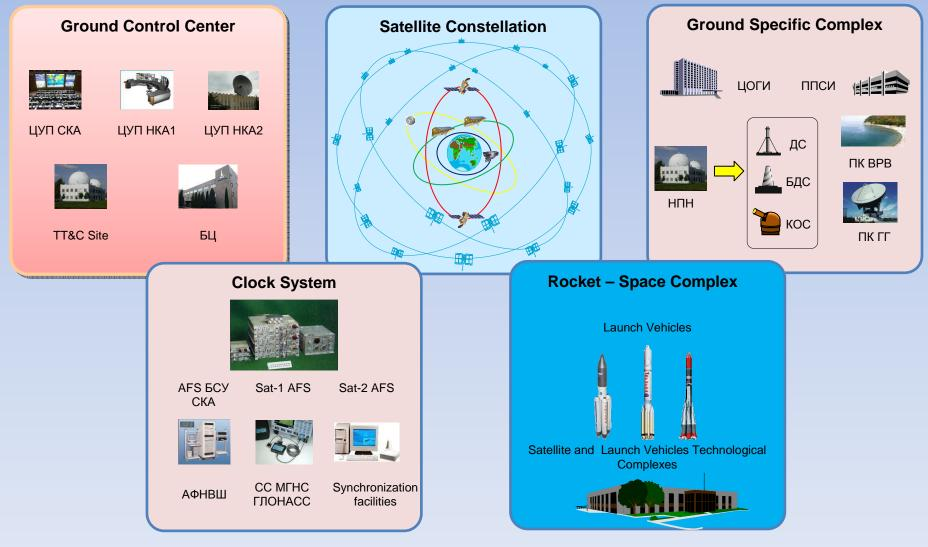
- improvement of PZ-90 system and the Earth's gravity field parameters
- determining the ocean plumb line deviation





GEOIK-3 (Perspective)

System Architecture







GRS-2011 Reference System

GRS-2011 – new national geodetic reference system (established December, 2012)

Regional
Geocentric
Aligned to ITRE at enoch

Aligned to ITRF at epoch 2011.0 within few centimeters

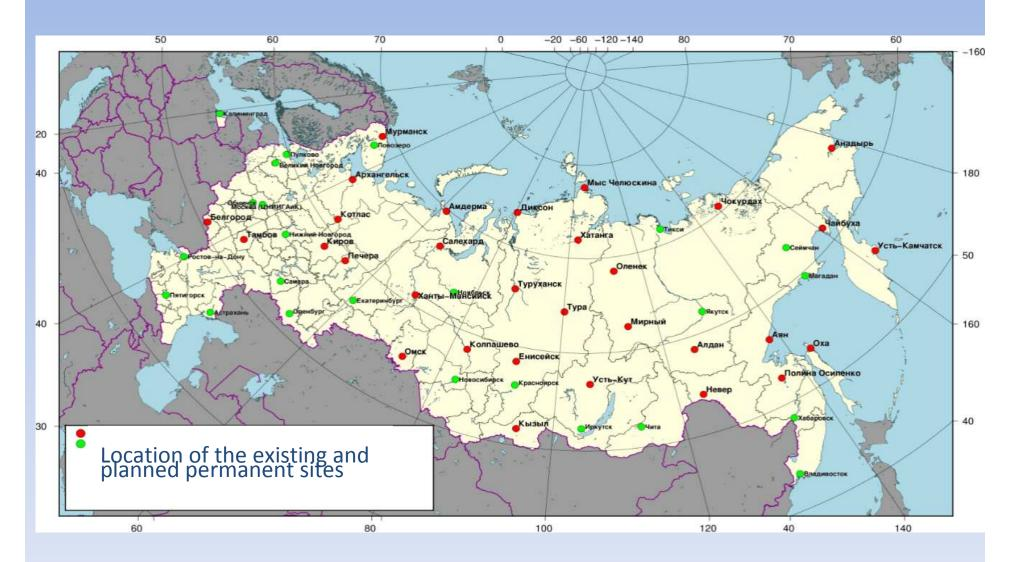
Basic software: BERNESE 5.1

"Geodetic" - to emphasize its "geodetic" appointment

On basis of GSR-2011 the Russian geodetic infrastructure will be modernized by 2017



GRS-2011 Geodetic Networks



ЦНИИМАШ TSNIIMASH







PZ-90.11 and GRS-2011 Fundamental Geodetic Constants

Name	Geocentric gravity constant (including atmosphere)	Angular velocity of Earth rotation	
Symbol	fM	ω	
Unit	km ³ / ²	rsd/c	
Name	Value		
PZ-90.11 (2010.0)	398600,4418	7,292115 . 10 ⁻⁵	
GRS-2011(2011.0)	398600,4415	7,292115 . 10 ⁻⁵	

PZ-90.11, GRS-2011 and ITRS Reference Ellipsoid Parameters

Name	Semi-major axis	Flattening factor		
Symbol	a	α (alpha)		
Unit	m	-		
Name	Value			
PZ-90.11	6378136	1/298,25784		
GRS-2011	6378136,5	1/298,2564151		
ITRS (GRS 80)	6 378 137	1/298,257222101		

PZ-90.11 Transformation Parameters

№ п/п	From	ΔX, m	ΔY, m	ΔΖ, m	Rx, mas	Ry, mas	Rz, mas	m, 10 ⁻⁶
1	PZ-90	-1,443	+0,156	+0,222	-2,30	+3,54	-134,21	-0,228
2	PZ-90.02	-0,373	+0,186	+0,202	-2,30	+3,54	-4,21	-0,008
3	GRS-2011	-0,000	+0,014	-0,008	-0,562	+0,019	+0,053	-0,0006
4	WGS 84 (G1150)	-0,013	+0,106	+0,022	-2,30	+3,54	-4,21	-0,008
5	ITRF2008	+0,003	+0,001	-0,000	-0,019	+0,042	-0,002	+0,000

Fundamental Base for unified of the Russian PNT



Quasar VLBI Network (IAA RAS)



Status of co-location sites in different networks

Technique	Network	Svetloe	Zelenchukska ya	Badary	
VLBI	IVS, EVN station (year)	Sv, 7380 (2003)	Zc, 7381 (2005)	Bd, 7382 (2006)	
GNSS	IGS, EPN station (year)	SVTL (2004)	ZECK (1997)	BADG (2011)	
SLR	ILRS station (year)	1888 (2012)	1889 (2012)	1890 (2012)	
DORIS	IDS station (year)			BADB (1992)	
All sites are the core station of the GGOS Network (2012)					

All sites are the core station of the GGOS Network (2012)

Consistency of VLBI-, GPS- and SLR-derived coordinates in ITRF with data obtained in co-location sites of local networks

Co-location site	[RT-32 - GNSS] (Epoch 2005.0)			[SLR-32 - GNSS] (Epoch 2005.0)		
	ΔN, mm	ΔE, mm	ΔH, mm	ΔN, mm	ΔE, mm	ΔH, mm
Svetloe	0	5	4	-3	-5	-17
Zelenchukskaya	-2	-12	-4	-3	11	-17
Badary	2	-15	16	19	19	13

IAA RAS resources for GLONASS fundamental maintenance:

Currently:

•Everyday determinations of UT1 for GLONASS from 1h sessions in e-VLBI mode (with 6 h delay since 2012) In future

•Global solutions for VLBI observations adjustment with simultaneous ICRF, ITRF and EOP corrections •Fundamental ephemeris Solar system bodies (EPM)

•Software for VLBI, GNSS and SLR data processing and for combination of SINEX-files



Future Plans



- 1. In accordance with the Government Decree:
- PZ-90.11 will be used in GLONASS since January 1, 2014
- Step-by-step transition of the surveying and mapping from SK-42 / SK-95 systems to GRS-2011 will be implemented before 2017
- Data on equipment and location of some sites of PZ-90.11 and GRS-2011 networks will be available for users
- 2. Fundamental base resources will be used for further improvements of PZ-90.11 and GRS-2011 systems
- 3. Expansion of the PZ-90.11 geodetic network is considered by deploying Roscosmos GLONASS stations in Antarctica and other territories
- 4. PZ-90.11 and GRS-2011 releases are planned every 3-5 years

Thank you for attention!